
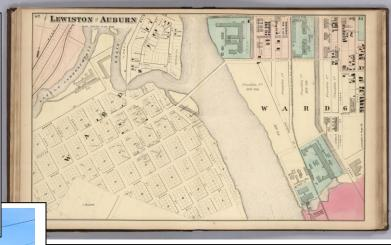


WEDNESDAY, OCTOBER 26

# WALTON ELEMENTARY SCHOOL 6 PM TO 8 PM















## NEW AUBURN RIVERWAY AND GREENWAY Final Design Public Informational Meeting





## Meeting Agenda

- 1. Introductions & Meeting Purpose
- 2. Project History and Context
- 3. Final Design Considerations
- 4. Main, Mill and Broad Street Improvements
- 5. Phased Project Development Plans
- 6. Project Timeline
- 7. Public Discussion

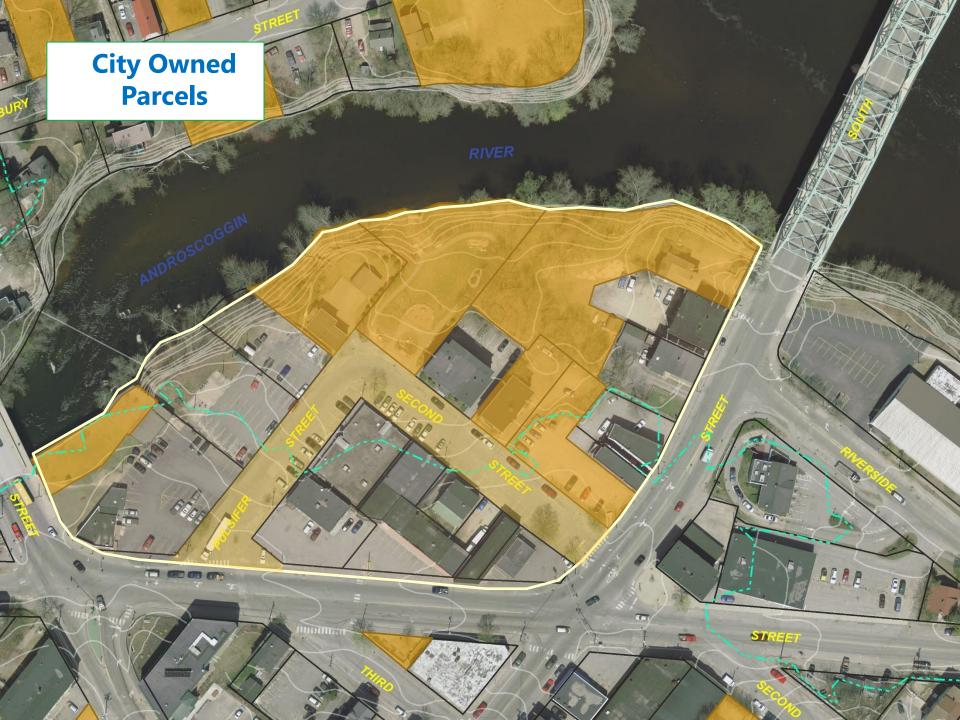
## **Meeting Purpose**

- Present the Current Greenway and Riverway Designs
- Explain the Project Timeline
- Receive Public Feedback

New Auburn Village Center Study | 7.28.14 **Project History** NEW AUBURN VILLAGE CENTER STUDY MRLD/TY LIN PROPOSED THREE STORY BUILDINGS 2014 Master Plan

## **Key Project Goals**

- Create a vibrant, safe streetscape
- Improve connectivity and pedestrian mobility
- Reclaim the floodplain for open space and form based redevelopment
- Increase housing density
- Promote growth and economic development







## Final Design Considerations

- Traffic and Pedestrian Accommodations (Main, Mill, Broad Streets)
- Riverway Layout
- Paccard Bells of St Louis Church locations, grouping and display designs (LA Arts Design Committee)
- Greenway Trail System materials, widths, features along the trail, ADA provisions
- River Access and Amenities

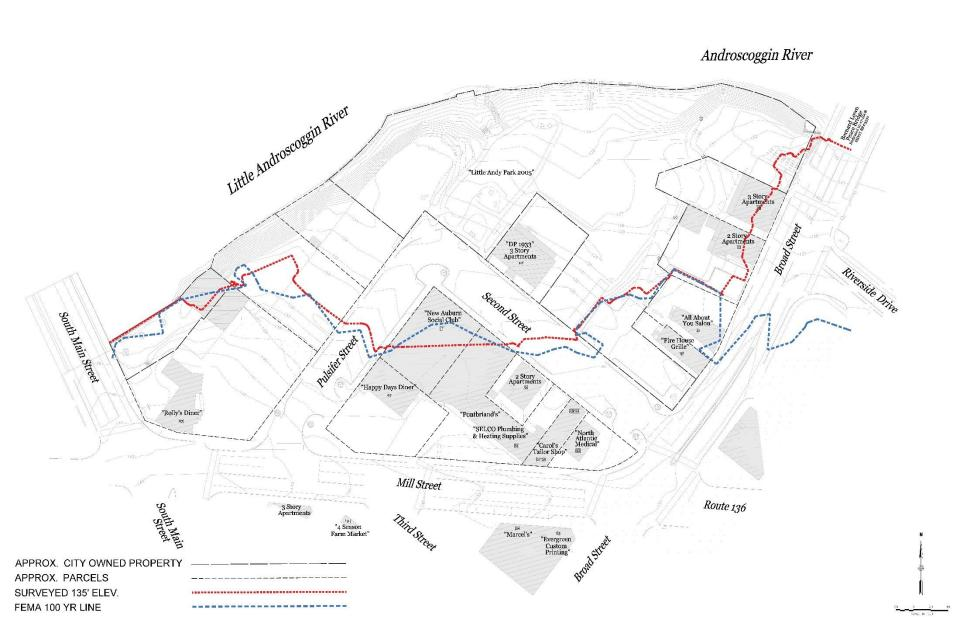
## Main / Mill / Broad Street Improvements



## **Proposed Riverway**



## **New Auburn Flood Resiliency Considerations**



## Paccard Bells of St Louis Church





## Implementation / Phasing Design Plans



### Existing Conditions | 2016

New Auburn Village Center 1 of 12 Phasing Strategy 10.26.2016









New Auburn Village Center Phasing Strategy 10.26.2016







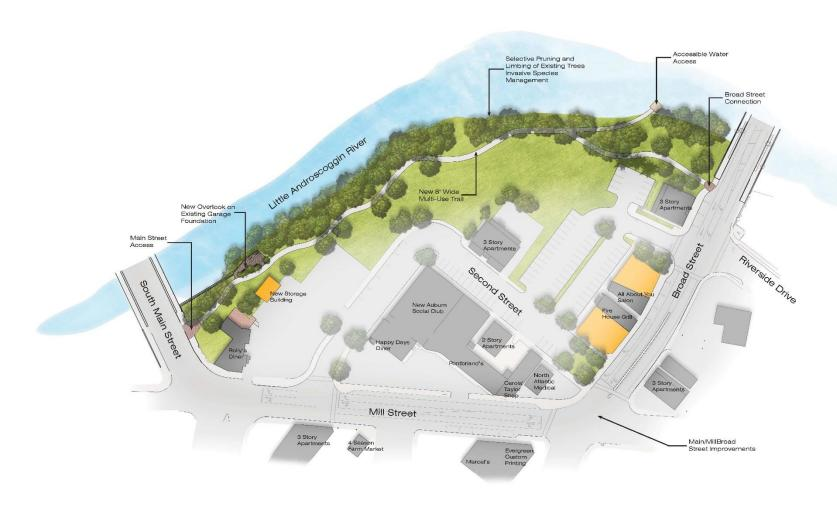
New Auburn Village Center Phasing Strategy 10.26.2016











New Auburn Village Center Phasing Strategy 10.26.2016





New Auburn Village Center Phasing Strategy 10.26.2016

5 of 12

0 01 12









Construction Season | 2019+

New Auburn Village Center Phasing Strategy 10.26.2016









Construction Season | 2019+

New Auburn Village Center **Phasing Strategy** 10.26.2016









Construction Season | 2019+ Construction of Greenway & Adjacent Riverway Segment - Activities

New Auburn Village Center 8 of 12 **Phasing Strategy**10.26,2016









Construction Season | 2019+ Construction of Greenway & Adjacent Riverway Segment - Features

New Auburn Village Center 9 of 12 Phasing Strategy 10.26.2016









1 - Greenway View West



2 - Greenway View East



3 - Section at Terraced Seating










4 - Bell Mounting Concepts

#### **Greenway Images**

New Auburn Village Center Phasing Strategy 10.26.2016











Construction Season | 2020-2040

New Auburn Village Center Phasing Strategy 10.26.2016







Construction Season | 2020-2040

New Auburn Village Center Phasing Strategy 10.26.2016







## **Project Timeline**

		2017									2018										2019									2020 - 2040							
	J	FN	1 A	М	J	J	Α	S	0	N [	) 1	F	М	ΑI	M J	J	Α	S	0	N [	) J	F	М	Α	М	J J	Α	S	0 1	N D							
City Acquire and Demolish 23 Broad St Building																				***************************************			roomoomoomoomoomoo								***************************************		***************************************				
Construct 1st Phase of Riverway Roadway and Parking Improvements																				***************************************			oonoonoonoonoonoonoon										***************************************				
Design Work on Main/Mill/Broad Street Improvements																				***************************************			emonemonemonemonemone										***************************************				
City Acquire Rolly's Garage to Make Way for Greenway Trail																							STREET TO THE PROPERTY OF THE										Vinena construction of the				
Construct Greenway Spine Trail and Riverfront Grading and Amenities																							roomoonoonoonoonoon								***************************************		***************************************				
Construct Main/Mill/Broad Street Improvements																				]			nonnonnonnonnonnonnonnon								***************************************						
City Acquire and Demolish 10 Second Street Building to Make Way for Riverway																							***************************************								***************************************						
Complete Riverway Construction																							oneeneeneeneeneeneeneenee														
Complete Greenway Construction																							***************************************										***************************************				
Redevelopment of Interior Site Parcels and Mill and Broad St. Commercial Spaces																							300000000000000000000000000000000000000														

## Please Share Your Thoughts with Us









### City of Auburn, Maine

Office of Economic and Community Development www.auburnmaine.gov | 60 Court Street Auburn, Maine 04210 207.333.6601

### New Auburn Village Center Plan Public Meeting #3

Held at Walton Elementary School on October 28, 2016

#### Public Comments, Questions and Staff responses

- Is slowing down traffic going to be a negative (to the driving public)?

  Answer: An expanded traffic study will examine ways to keep traffic moving but at a slower/safer speed. In addition, street parking, bump outs and pedestrian crossing will be considered. Changing the public's attitudes about driving will take time (and education). The most recent proposal to change lanes (and traffic speed) on Court Street was met with strong resistance.
- The new Pettengill Park raised pedestrian platform was brought up as an example of what's proposed in New Auburn. Council member Walker mentioned that it seemed to be working well.
  - Answer: The City Council allocated funding to construct a pedestrian platform mid-block on Mill Street. There will be an opportunity for public input before the final design has been determined.
- A concern was raised that the Riverway was going to become a cut-through between Broad and Main Street. It was mentioned that Second Street was already acting as a cut through.
  - Answer: The design of the Riverway Road will involve a number of traffic calming features (2 raised cross walks, street parking and narrow travel lanes), which should discourage cut through traffic.
- Will the streets be "downsized"?

  Answer: We can't answer that question until the public input and design process happens. A goal of the street design is to slow traffic down and make the roads safer for pedestrians. Downsizing a road, also known as a road diet, is one common way to achieve that.
- The scope of the road design should include the area of the Art Wall on Main Street. There's opportunity to add lanes in the east bound direction to relieve the afternoon back up that occurs now.
  - Answer: The staff will look into this when the Main, Mill and Broad traffic study take place.
- Has there been interest from outside investors in the project?

  Answer: The Staff has gotten interest from Local and Portland area developers
- How recent is the flood plain information that was mentioned?

  A land survey was done a month ago to measure specific elevations on 2 building in the project area. The information gathered has been sent to FEMA in an effort to amend the 100 year flood plain designation, which, if successful, will allow the 2 buildings to not have to pay for flood insurance. In general, the final design, when completed will raise a significant area out of the flood plain.

- Is the redevelopment plan going to meet the parking requirements for the new buildings and uses?
  - Answer: The New Auburn Village Center Plan area has been rezoned to Form Based Code, which generally reduces the parking requirements. Until actual plans are submitted we wouldn't know about a project meeting the parking requirement.
- Joe Crowley of the New Auburn Social Club spoke about it's importance of it's to the community; historically, job creation and the investments recently made. He wanted to make sure that the communication lines with the City were improved. The Social Club felt left out of the process and here was a meeting presenting a final plan. The Social Club also provided shared parking for Rolly's and other community functions, important space for meetings, fund raising and social gatherings. Mr. Crowley wanted to make sure the Social Club continued to hold its importance in New Auburn as the project moved forward.

Answer: The Staff will continue to meet with the New Auburn Social Club and all other property owners and businesses that will be affected by the redevelopment plan.

- The Saint Louis Bells generated a number of comments.
  - o They should be placed in a prominent place that could overlook the area.
  - o They should be kept under cover and protected, just as they were when they were inside the church.
  - A number of attendees wanted to see the bells near the intersection of Broad and Mill Street.
  - Others wanted to see the bells at the intersection of Broad Street and the new Riverway.
  - o The consensus of the group seemed to keep the bells together.
  - One single protected place.
  - O Would like to see a tall structure to house them in.
  - O Use the design features of the bells to guide or make part of the structure's design. Note: City Staff announced at the 10/26 public meeting that the City was in the process of having LA Arts assist in selecting a designer and citizen committee to help in the final location and design of the St. Louis Bells.
- We need to change the driving public's habit of driving too fast! *Answer: Staff agrees!*
- How will parking be handled during construction of Phase 1?

  Answer: Prior to construction activity, staging areas for construction vehicles and alternative parking areas will be arranged.
- Work with and don't negatively impact businesses during construction.

  Answer: The staff is planning on having regular meetings with businesses and property owners impacted by the New Auburn Village Center redevelopment construction activity.
- Be careful where you place a dock or put in for boats. There's little flow in the Little Androscoggin River right now but at times (spring thaw for example) there a dangerous flow that could be life threatening.
  - Answer: The Staff has selected a good location for a new handicapped accessible walkway, ramp and dock along the bank of the Androscoggin River that has improved water access (depth). Any dock or location at the edge or in the water will have signage cautioning users.



### City of Auburn, Maine

Office of Economic and Community Development www.auburnmaine.gov | 60 Court Street Auburn, Maine 04210 207.333.6601

- Would like to see the Little Androscoggin River dredged to make it deeper for boating access.
  - Answer: While this would be very helpful in improving access to the river, dredging streams or rivers would require extensive study and permitting from the Maine DEP and/or Army Corp of Engineers. This does not seem feasible at this time.
- Like the idea of adding more walking paths. Connect this project to the Riverwalk and Lewiston's trails.
  - Answer: The Staff agrees whole heartedly and is working with Lewiston to expand and link our cities urban trail systems.